FSA INFO PACKET



TRACT 2-OGLE CO, IL 80± ACRES





/ Non-Cropland

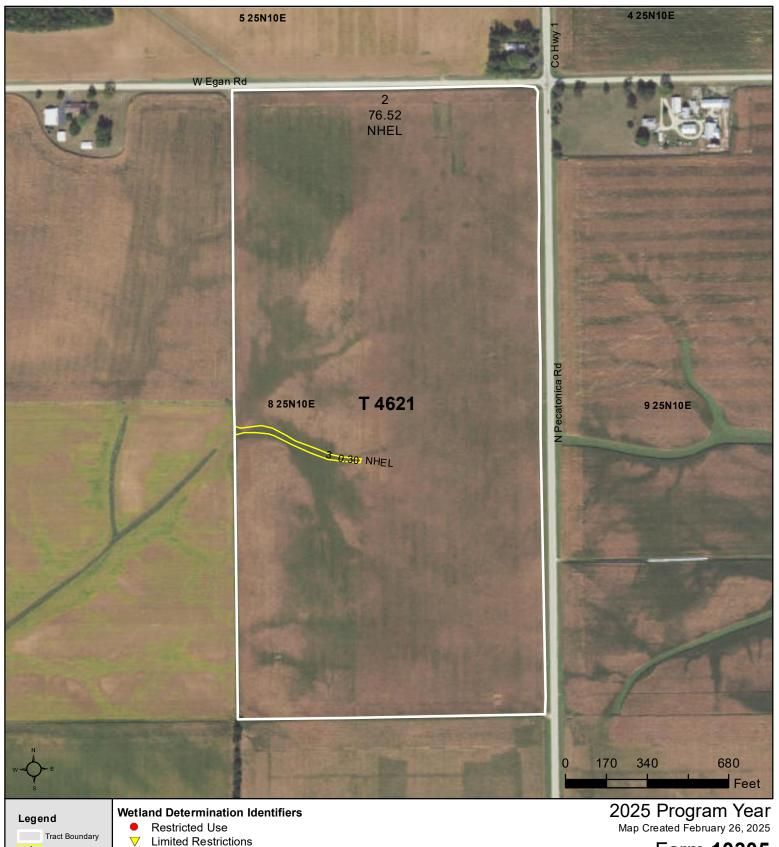
Cropland

CRP

Exempt from Conservation

Compliance Provisions

Ogle County, Illinois



Tract Cropland Total: 76.82 acres

Farm 10305

Tract **4621**

ILLINOIS OGLE

United States Department of Agriculture Farm Service Agency

Abbreviated 156 Farm Record

FARM: 10305

Prepared: 5/7/25 11:01 AM CST

Crop Year: 2025

Operator Name

Form: FSA-156EZ

: EARL R KLINGER

CRP Contract Number(s) : None

See Page 2 for non-discriminatory Statements.

: 17-141-2020-25 Recon ID

Transferred From : None ARCPLC G/I/F Eligibility : Eligible

	Farm Land Data								
Farmland	Cropland	DCP Cropland	WBP	BP EWP WRP	GRP	Sugarcane	Farm Status	Number Of Tracts	
76.82	76.82	76.82	0.00	0.00	0.00	0.00	0.0	Active	1
State Conservation	Other Conservation	Effective DCP Cropland		Double Cropped		CRP	MPL	DCP Ag.Rel. Activity	SOD
0.00	0.00	76.82		0.	00	0.00	0.00	0.00	0.00

Crop Election Choice							
ARC Individual ARC County Price Loss Coverage							
None	CORN, SOYBN	None					

DCP Crop Data							
Crop Name	Base Acres	PLC Yield	HIP				
Corn	38.20	0.00	168				
Soybeans	38.10	0.00	52	0			

TOTAL 76.30 0.00

NOTES

Tract Number : 4621

: 88A-11 LFR-8 Description : ILLINOIS/OGLE **FSA Physical Location** : ILLINOIS/OGLE **ANSI Physical Location**

BIA Unit Range Number

: NHEL: No agricultural commodity planted on undetermined fields **HEL Status**

Wetland Status : Tract does not contain a wetland

WL Violations : None

Owners : MAX J WENZEL TRUST Other Producers : JASON A KLINGER

Recon ID : None

Tract Land Data									
Farm Land	Cropland	DCP Cropland	WBP	EWP	WRP	GRP	Sugarcane		
76.82	76.82	76.82	0.00	0.00	0.00	0.00	0.0		

ILLINOIS OGLE

United States Department of Agriculture Farm Service Agency

FARM: 10305

Crop Year: 2025

Prepared: 5/7/25 11:01 AM CST

Abbreviated 156 Farm Record

Tract 4621 Continued ...

Form: FSA-156EZ

State Conservation	Other Conservation	Effective DCP Cropland	Double Cropped	CRP	MPL	DCP Ag. Rel Activity	SOD
0.00	0.00	76.82	0.00	0.00	0.00	0.00	0.00

DCP Crop Data							
Crop Name Base Acres CCC-505 CRP Reduction Acres PLC Yield							
Corn	38.20	0.00	168				
Soybeans	38.10	0.00	52				

TOTAL 76.30 0.00

146	7123

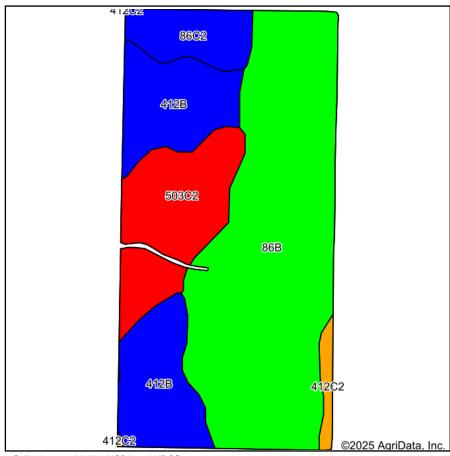
NOTES

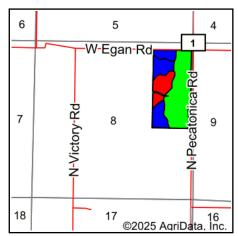
In accordance with Federal civil rights law and U.S. Department of Agriculture (USDA) civil rights regulations and policies, the USDA, its Agencies, offices, and employees, and institutions participating in or administering USDA programs are prohibited from discriminating based on race, color, national origin, religion, sex, disability, age, marital status, family/parental status, income derived from a public assistance program, political beliefs, or reprisal or retaliation for prior civil rights activity, in any program or activity conducted or funded by USDA (not all bases apply to all programs). Remedies and complaint filing deadlines vary by program or incident.

Persons with disabilities who require alternative means of communication for program information (e.g., Braille, large print, audiotape, American Sign Language, etc.) should contact the responsible Agency or USDA's TARGET Center at (202) 720-2600 (voice and TTY) or contact USDA through the Federal Relay Service at (800) 877-8339. Additionally, program information may be made available in languages other than English.

To file a program discrimination complaint, complete the USDA Program Discrimination Complaint Form, AD-3027, found online at How to File a Program Discrimination Complaint and at any USDA office or write a letter addressed to USDA and provide in the letter all of the information requested in the form. To request a copy of the complaint form, call (866) 632-9992. Submit your completed form or letter to USDA by: (1) Mail: U.S. Department of Agriculture Office of the Assistant Secretary for Civil Rights, 1400 Independence Avenue, SW Washington, D.C. 20250-9410; (2) Fax: (202) 690-7442; or (3) Email: program.intake@usda.gov. USDA is an equal opportunity provider, employer, and lender.

Soils Map





State: Illinois
County: Ogle

Location: 8-25N-10E
Township: Leaf River

Acres: **76.57**Date: **3/28/2025**







Soils data provided by USDA and NRCS.

Area Sym	nbol: IL141, Soil Area Version: 2	23						
Code	Soil Description	Acres	Percent of field	II. State Productivity Index Legend	*Corn Bu/A	*Soybeans Bu/A	*Wheat Bu/A	*Crop productivity index for optimum management
**86B	Osco silt loam, 2 to 5 percent slopes	40.87	53.3%		**187	**59	**74	**138
**412B	Ogle silt loam, 2 to 5 percent slopes	16.82	22.0%		**175	**56	**69	**130
**503C2	Rockton silt loam, 5 to 10 percent slopes, eroded	12.34	16.1%		**127	**43	**56	**96
**86C2	Osco silt loam, 5 to 10 percent slopes, eroded	5.27	6.9%		**178	**56	**70	**131
**412C2	Ogle silt loam, 5 to 10 percent slopes, eroded	1.27	1.7%		**165	**53	**65	**122
	•		•	Weighted Average	173.7	55.5	69.6	128.7

Table: Optimum Crop Productivity Ratings for Illinois Soil EFOTG are sourced from Bulletin 811 calculated Map Unit Base Yield Indices, and adjusted (Adj) for slope, erosion, and surface texture. Publication Date: 01-28-2025

Crop yields and productivity (B811 EFOTG) are maintained at the following USDA web site: 2023 Illinois Soil Productivity and Yield Indices: https://efotg.sc.egov.usda.gov/#/state/IL/documents/section=2&folder=52809

^{*} The flood/pond factor has been removed for B811 indexes and yields.

^{**} Base indexes from Bulletin 811 adjusted for slope, erosion, and surface texture according to the II. Soils EFOTG