# **FSA INFO PACKET**



TRACT 4-OGLE CO, IL 119.97± ACRES



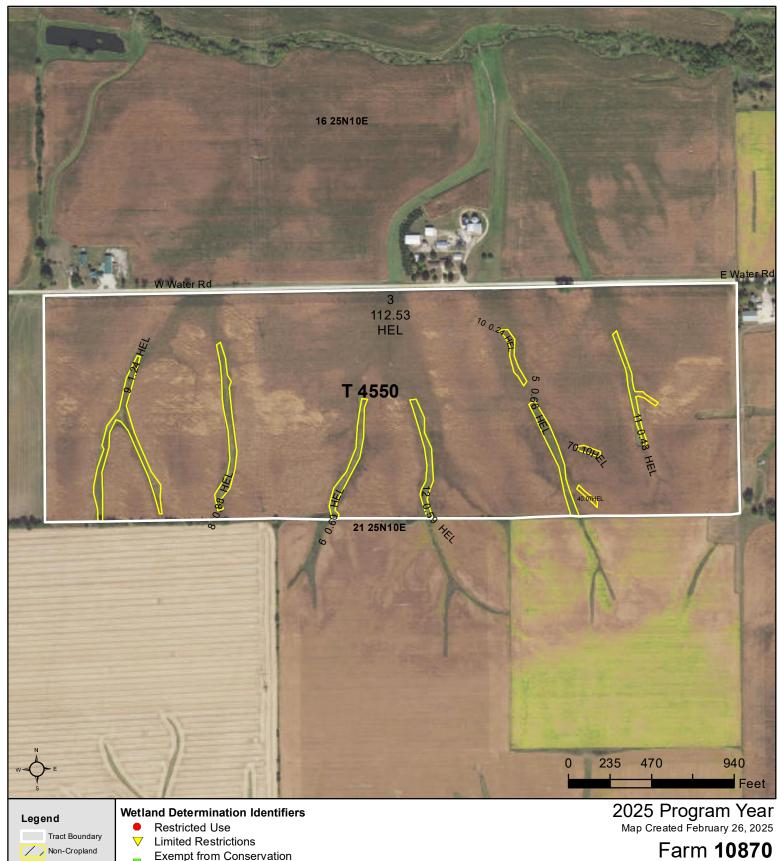


Cropland

CRP

Compliance Provisions

## **Ogle County, Illinois**



Tract Cropland Total: 117.39 acres

Tract **4550** 

**ILLINOIS** 

**OGLE** 

**United States Department of Agriculture** Farm Service Agency

FARM: 10870

**Prepared**: 5/7/25 11:06 AM CST

Crop Year: 2025

Form: FSA-156EZ

See Page 3 for non-discriminatory Statements.

### Abbreviated 156 Farm Record

**Operator Name** : EARL R KLINGER

CRP Contract Number(s) : None

Recon ID : 17-141-2023-187

**Transferred From** : None ARCPLC G/I/F Eligibility : Eligible

#### **NOTES**

**Tract Number** : 4550

Description 88B11 LFR-21 : ILLINOIS/OGLE **FSA Physical Location** ANSI Physical Location : ILLINOIS/OGLE

BIA Unit Range Number

: HEL field on tract. Conservation system being actively applied **HEL Status** 

**Wetland Status** : Tract does not contain a wetland

**WL Violations** : None

: MAX J WENZEL TRUST, RICHARD H WENZEL TRUST **Owners** 

Other Producers : JASON A KLINGER

Recon ID : None

	Tract Land Data								
Farm Land	rm Land Cropland DCP Cropland		WBP	EWP	WRP	GRP	Sugarcane		
117.39	117.39	117.39	0.00	0.00	0.00	0.00	0.0		

ILLINOIS OGLE

Form: FSA-156EZ

USDA United States Department of Agriculture Farm Service Agency

FARM: 10870

Prepared: 5/7/25 11:06 AM CST

Crop Year: 2025

Abbreviated 156 Farm Record

Tract 4550 Continued ...

State Conservation	Other Conservation	Effective DCP Cropland	Double Cropped	CRP	MPL	DCP Ag. Rel Activity	SOD	
0.00	0.00	117.39	0.00	0.00	0.00	0.00	0.00	

DCP Crop Data								
Crop Name Base Acres CCC-505 CRP Reduction Acres PLC Yield								
Corn	62.80	0.00	163					
Soybeans	54.20	0.00	50					

TOTAL 117.00 0.00

TOTAL	1	17.00	0.00			
		NOTES				
_						
· · · · · · · · · · · · · · · · · · ·						
		0				
		- 16 - 16				
						<del></del>
			8			
			ž			8

ILLINOIS OGLE

Form: FSA-156EZ

USDA United States D
Farm Service A

United States Department of Agriculture Farm Service Agency

Abbreviated 156 Farm Record

FARM: 10870

Prepared: 5/7/25 11:06 AM CST

Crop Year: 2025

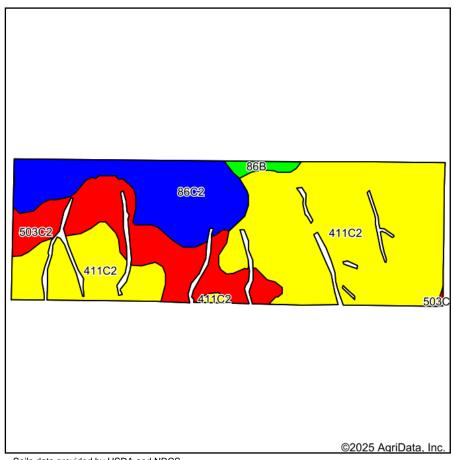
In accordance with Federal civil rights law and U.S. Department of Agriculture (USDA) civil rights regulations and policies, the USDA, its Agencies, offices, and employees, and institutions participating in or administering USDA programs are prohibited from discriminating based on race, color, national origin, religion, sex, disability, age, marital status, family/parental status, income derived from a public assistance program, political beliefs, or reprisal or retaliation for prior civil rights activity, in any program or activity conducted or funded by USDA (not all bases apply to all programs). Remedies and complaint filling deadlines vary by program or incident.

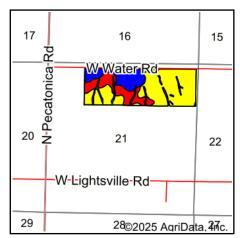
Persons with disabilities who require alternative means of communication for program information (e.g., Braille, large print, audiotape, American Sign Language, etc.) should contact the responsible Agency or USDA's TARGET Center at (202) 720-2600 (voice and TTY) or contact USDA through the Federal Relay Service at (800) 877-8339. Additionally, program information may be made available in languages other than English.

To file a program discrimination complaint, complete the USDA Program Discrimination Complaint Form, AD-3027, found online at How to File a Program Discrimination Complaint and at any USDA office or write a letter addressed to USDA and provide in the letter all of the information requested in the form. To request a copy of the complaint form, call (866) 632-9992. Submit your completed form or letter to USDA by: (1) Mail: U.S. Department of Agriculture Office of the Assistant Secretary for Civil Rights, 1400 Independence Avenue, SW Washington, D.C. 20250-9410; (2) Fax: (202) 690-7442; or (3) Email: program.intake@usda.gov. USDA is an equal opportunity provider, employer, and lender.

Page: 3 of 3

## Soils Map





State: Illinois Ogle County:

21-25N-10E Location: Township: Leaf River

Acres: 112.53 Date: 5/8/2025







Soils data provided by USDA and NRCS.

Area Sym	nbol: IL141, Soil Area	a Versio	n: 23								_
Code	Soil Description	Acres	Percent of field	II. State Productivity Index Legend	Corn Bu/A	Soybeans Bu/A	Crop productivity index for optimum management	*n NCCPI Overall	*n NCCPI Corn	*n NCCPI Small Grains	*n NCCPI Soybeans
**411C2	Ashdale silt loam, 5 to 10 percent slopes, eroded	66.96	59.5%		**158	**50	**116	83	83	70	65
**86C2	Osco silt loam, 5 to 10 percent slopes, eroded	22.65	20.1%		**178	**56	**131	84	84	71	65
**503C2	Rockton silt loam, 5 to 10 percent slopes, eroded	21.46	19.1%		**127	**43	**96	52	52	43	30
**86B	Osco silt loam, 2 to 5 percent slopes	1.46	1.3%		**187	**59	**138	92	92	76	78
	•	-	· \	Veighted Average	156.5	50	115.5	*n 77.4	*n 77.4	*n 65.1	*n 58.5

Table: Optimum Crop Productivity Ratings for Illinois Soil EFOTG are sourced from Bulletin 811 calculated Map Unit Base Yield Indices, and adjusted (Adj) for slope, erosion, flooding, and surface texture. Publication Date: 01-28-2025

Crop yields and productivity (B811 EFOTG) are maintained at the following USDA web site: 2023 Illinois Soil Productivity and Yield Indices: https://efotg.sc.egov.usda.gov/#/state/IL/documents/section=2&folder=52809

<sup>\*\*</sup> Base indexes from Bulletin 811 adjusted for slope, erosion, flooding, and surface texture according to the II. Soils EFOTG

<sup>\*</sup>n: The aggregation method is "Weighted Average using all components"