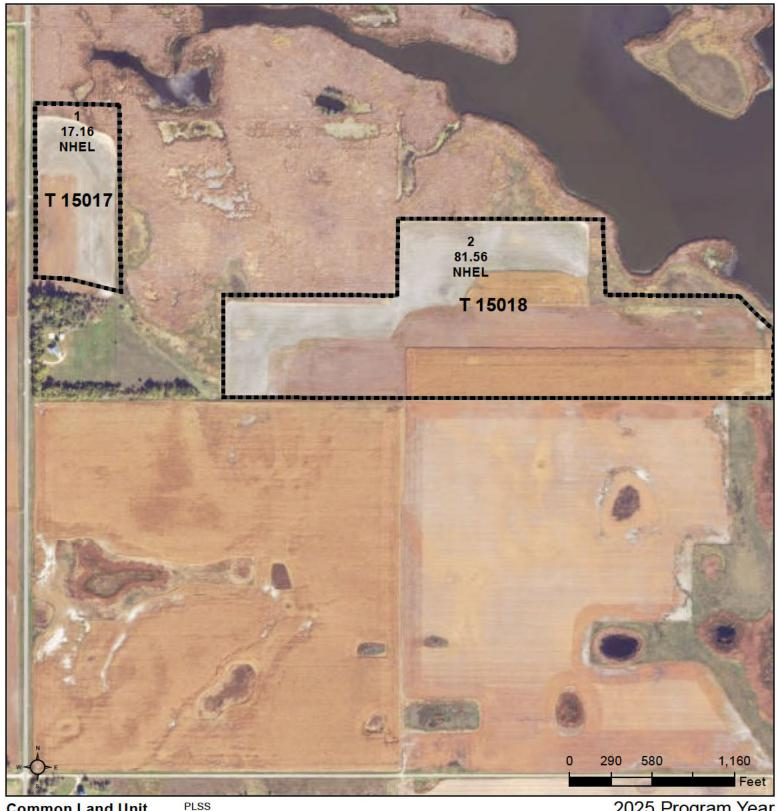
FSA INFO PACKET





Brown County, South Dakota



Common Land Unit

Cropland

Tract Boundary Wetland Determination Identifiers

Restricted Use

Limited Restrictions

Exempt from Conservation Compliance Provisions

2025 Program Year Map Created October 11, 2024

Farm **12900**

35-127N-60W-Brown

United States Department of Agriculture (USDA) Farm Service Agency (FSA) maps are for FSA Program administration only. This map does not represent a legal survey or reflect actual ownership; rather it depicts the information provided directly from the producer and/or National Agricultural Imagery Program (NAIP) imagery. The producer accepts the data as is and assumes all risks associated with its use. USDA-FSA assumes no responsibility for actual or consequential damage incurred as a result of any user's reliance on this data outside FSA Programs. Wetland identifiers do not represent the size, shape, or specific determination of the area. Refer to your original determination (CPA-026 and attached maps) for exact boundaries and determinations or contact USDA Natural Resources Conservation Service (NRCS).



Brown County, South Dakota



Common Land Unit

Tract Boundary

Non-Cropland
Cropland

2025 Program Year Map Created October 29, 2024

Farm **14770**

Wetland Determination Identifiers

Restricted Use

Limited Restrictions

Exempt from Conservation Compliance Provisions

35-127N-60W-Brown

United States Department of Agriculture (USDA) Farm Service Agency (FSA) maps are for FSA Program administration only. This map does not represent a legal survey or reflect actual ownership; rather it depicts the information provided directly from the producer and/or National Agricultural Imagery Program (NAIP) imagery. The producer accepts the data as is and assumes all risks associated with its use. USDA-FSA assumes no responsibility for actual or consequential damage incurred as a result of any user's reliance on this data outside FSA Programs. Wetland identifiers do not represent the size, shape, or specific determination of the area. Refer to your original determination (CPA-026 and attached maps) for exact boundaries and determinations or contact USDA Natural Resources Conservation Service (NRCS).

SOUTH DAKOTA

Form: FSA-156EZ

BROWN

United States Department of Agriculture Farm Service Agency

Abbreviated 156 Farm Record

FARM: 14770

Prepared: 10/29/24 11:04 AM CST

Crop Year: 2025

See Page 2 for non-discriminatory Statements.

Operator Name

CRP Contract Number(s) : None

Recon ID : 46-013-2025-35

Transferred From : None ARCPLC G/I/F Eligibility : Eligible

	Farm Land Data									
Farmland	Cropland	DCP Cropland	WBP	EWP	WRP	GRP	Sugarcane	Farm Status	Number Of Tracts	
14.14	0.00	0.00	0.00	0.00	0.00	0.00	0.0	Active	1	
State Conservation	Other Conservation	Effective DCP	Cropland	d Double Cropped		CRP	MPL	DCP Ag.Rel. Activity	SOD	
0.00	0.00	0.00)	0.	00	0.00	0.00	0.00	0.00	

	Crop Election Choice	
ARC Individual	ARC County	Price Loss Coverage
None	None	SOYBN

		DCP Crop Data		
Crop Name	Base Acres	CCC-505 CRP Reduction Acres	PLC Yield	HIP

NOTES

Tract Number : 16824

Description : 14A in SWNW 35-127-60 : SOUTH DAKOTA/BROWN **FSA Physical Location** : SOUTH DAKOTA/BROWN **ANSI Physical Location**

BIA Unit Range Number

HEL Status : NHEL: No agricultural commodity planted on undetermined fields

Wetland Status Tract contains a wetland or farmed wetland

WL Violations None

Owners

Other Producers : None

Recon ID : 46-013-2025-34

	Tract Land Data									
Farm Land	Cropland	DCP Cropland	WBP	EWP	WRP	GRP	Sugarcane			
14.14	0.00	0.00	0.00	0.00	0.00	0.00	0.0			
State Conservation	Other Conservation	Effective DCP Cropland	Double Cropped	CRP	MPL	DCP Ag. Rel Activity	SOD			
0.00	0.00	0.00	0.00	0.00	0.00	0.00	0.00			

SOUTH DAKOTA BROWN

Form: FSA-156EZ

USDA United States Department of Agriculture Farm Service Agency

Abbreviated 156 Farm Record

FARM: 14770

Prepared: 10/29/24 11:04 AM CST

Crop Year: 2025

Tract 16824 Continued ... Crop Name Base Acres CCC-505 CRP Reduction Acres PLC Yield NOTES

In accordance with Federal civil rights law and U.S. Department of Agriculture (USDA) civil rights regulations and policies, the USDA, its Agencies, offices, and employees, and institutions participating in or administering USDA programs are prohibited from discriminating based on race, color, national origin, religion, sex, gender identity (including gender expression), sexual orientation, disability, age, marital status, family/parental status, income derived from a public assistance program, political beliefs, or reprisal or retaliation for prior civil rights activity, in any program or activity conducted or funded by USDA (not all bases apply to all programs). Remedies and complaint filing deadlines vary by program or incident.

Persons with disabilities who require alternative means of communication for program information (e.g., Braille, large print, audiotape, American Sign Language, etc.) should contact the responsible Agency or USDA's TARGET Center at (202) 720-2600 (voice and TTY) or contact USDA through the Federal Relay Service at (800) 877-8339. Additionally, program information may be made available in languages other than English.

To file a program discrimination complaint, complete the USDA Program Discrimination Complaint Form, AD-3027, found online at http://www.ascr.usda.gov/complaint-filing_cust.html and at any USDA office or write a letter addressed to USDA and provide in the letter all of the information requested in the form. To request a copy of the complaint form, call (866) 632-9992. Submit your completed form or letter to USDA by: (1) mail: U.S. Department of Agriculture Office of the Assistant Secretary for Civil Rights 1400 Independence Avenue, SW Washington, D.C. 20250-9410; (2) fax: (202) 690-7442; or (3) e-mail: program.intake@usda.gov, USDA is an equal opportunity provider, employer, and lender.

SOUTH DAKOTA

BROWN

United States Department of Agriculture Farm Service Agency



Abbrevlated 156 Farm Record

Operator Name

Form: FSA-156EZ

CRP Contract Number(s) : None Recon ID : 46-013-2017-245

See Page 3 for non-discriminatory Statements

Transferred From : None

ARCPLC G/VF Eligibility



	_		a.v.	 0		
Farmland			2			
						1
				MPL	DCP Ag.Rel. Activity	SOD
		V)		0.00	0.00	0.00

	Price Loss Coverage
	SNFLR

	PLC Yield	НІР
	9	0

	<u>-</u>
8	
	()
	1
	1
×	
-	

_				\$			
Farm Land	Cropland	DCP Cropland	WBP	EWP	WRP	GRP	Sugarcane

SOUTH DAKOTA BROWN

Farm Service Agency

Abbreviated 156 Farm Record

Form: FSA-156EZ

United States Department of Agriculture

FARM: 12900

Prepared: 10/29/24 11:04 AM CST

Crop Year: 2025

Tract 11805 Continued ...

State Conservation	Other Conservation	Effective DCP Cropland	Double Cropped	CRP	MPL	DCP Ag. Rel Activity	SOD

DCP Crop Data								
Crop Name	Base Acres	CCC-505 CRP Reduction Acres	PLC Yield					

NOTES

Tract Number : 15017

Description : 17.16A in W5NW 35 127 60 **FSA Physical Location** : SOUTH DAKOTA/BROWN **ANSI Physical Location** : SOUTH DAKOTA/BROWN

BIA Unit Range Number

HEL Status : NHEL: No agricultural commodity planted on undetermined fields

Wetland Status : Tract does not contain a wetland

WL Violations None

Owners

Other Producers : None

Recon ID : 46-013-2016-9

	Tract Land Data								
Farm Land	Cropland	DCP Cropland	WBP	EWP	WRP	GRP	Sugarcane		
17.16	17.16	17.16	0.00	0.00	0.00	0.00	0.0		
State Conservation	Other Conservation	Effective DCP Cropland	Double Cropped	CRP	MPL	DCP Ag. Rel Activity	SOD		
0.00	0.00	17.16	0.00	0.00	0.00	0.00	0.00		

DCP Crop Data					
Crop Name	Base Acres	CCC-505 CRP Reduction Acres	PLC Yield		
Corn	10.34	0.00	154		
Sunflowers	0.53	0.00	1286		
Soybeans	5.69	0.00	41		

TOTAL 16.56 0.00

NOTES

SOUTH DAKOTA BROWN

Form: FSA-156EZ

USDA United States Department of Agriculture Farm Service Agency

Abbreviated 156 Farm Record

FARM: 12900

Prepared: 10/29/24 11:04 AM CST

Crop Year: 2025

Tract Number : 15018

 Description
 : 81.56A in S5N5 35 127 60

 FSA Physical Location
 : SOUTH DAKOTA/BROWN

 ANSI Physical Location
 : SOUTH DAKOTA/BROWN

BIA Unit Range Number

HEL Status : NHEL: No agricultural commodity planted on undetermined fields

Wetland Status : Tract does not contain a wetland

WL Violations : None

Owners :

Other Producers : None

Recon ID : 46-013-2016-9

Tract Land Data							
Farm Land	Cropland	DCP Cropland	WBP	EWP	WRP	GRP	Sugarcane
81.56	81.56	81.56	0.00	0.00	0.00	0.00	0.0
State Conservation	Other Conservation	Effective DCP Cropland	Double Cropped	CRP	MPL	DCP Ag. Rel Activity	SOD
0.00	0.00	81.56	0.00	0.00	0.00	0.00	0.00

DCP Crop Data					
Crop Name	Base Acres	CCC-505 CRP Reduction Acres	PLC Yield		
Corn	49.13	0.00	154		
Sunflowers	2.53	0.00	1286		
Soybeans	27.04	0.00	41		

TOTAL 78.70 0.00

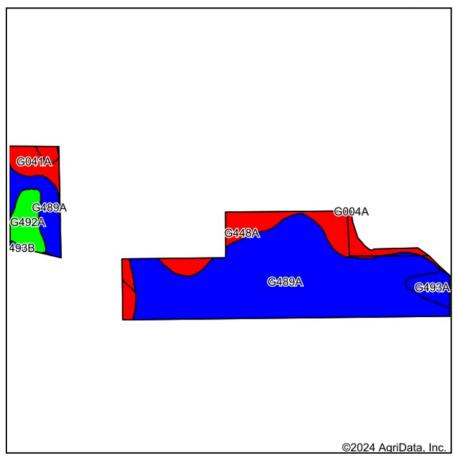
NOTES


In accordance with Federal civil rights law and U.S. Department of Agriculture (USDA) civil rights regulations and policies, the USDA, its Agencies, offices, and employees, and institutions participating in or administering USDA programs are prohibited from discriminating based on race, color, national origin, religion, sex, gender identity (including gender expression), sexual orientation, disability, age, marital status, family/parental status, income derived from a public assistance program, political beliefs, or reprisal or retaliation for prior civil rights activity, in any program or activity conducted or funded by USDA (not all bases apply to all programs). Remedies and complaint filing deadlines vary by program or incident.

Persons with disabilities who require alternative means of communication for program information (e.g., Braille, large print, audiotape, American Sign Language, etc.) should contact the responsible Agency or USDA's TARGET Center at (202) 720-2600 (voice and TTY) or contact USDA through the Federal Relay Service at (800) 877-8339. Additionally, program information may be made available in languages other than English.

To file a program discrimination complaint, complete the USDA Program Discrimination Complaint Form, AD-3027, found online at http://www.ascr.usda.gov/complaint.filing_cust.html and at any USDA office or write a letter addressed to USDA and provide in the letter all of the information requested in the form. To request a copy of the complaint form, call (866) 632-9992. Submit your completed form or letter to USDA by: (1) mail: U.S. Department of Agriculture Office of the Assistant Secretary for Civil Rights 1400 Independence Avenue, SW Washington, D.C. 20250-9410; (2) fax: (202) 690-7442; or (3) e-mail: program.intake@usda.gov. USDA is an equal opportunity provider, employer, and lender.

Soils Map





State: South Dakota

County: Brown

Location: **35-127N-60W** Township: **North Detroit**

Acres: 101.45
Date: 10/29/2024







Soils data provided by USDA and NRCS.

Area Symbol: SD013, Soil Area Version: 29					
Code	Soil Description	Acres	Percent of field	PI Legend	Productivity Index
G489A	Gardena-Glyndon silt loams, 0 to 2 percent slopes	72.12	71.1%		89
G448A	Arveson loam, saline, 0 to 1 percent slopes	13.96	13.8%		31
G041A	Borup loam, 0 to 1 percent slopes	5.42	5.3%		45
G492A	Gardena very fine sandy loam, 0 to 2 percent slopes	5.26	5.2%		92
G493A	Eckman-Gardena very fine sandy loams, 0 to 2 percent slopes	3.47	3.4%		90
G044A	Colvin silt loam, 0 to 1 percent slopes, frequently ponded	0.89	0.9%		22
G493B	Eckman-Gardena very fine sandy loams, 2 to 6 percent slopes	0.33	0.3%		84
Weighted Average				78.3	